## Scholars Academic Journal of Biosciences (SAJB)

Sch. Acad. J. Biosci., 2015; 3(11):878-885 ©Scholars Academic and Scientific Publisher (An International Publisher for Academic and Scientific Resources) www.saspublishers.com

## **Research Article**

ISSN 2321-6883 (Online) ISSN 2347-9515 (Print)

**DOI :** 10.36347/sajb.2015.v03i11.002

## Biodiversity and conservation status of Ichthyofauna of the river Island Majuli, India

Hazarika A.K<sup>1</sup>, Bordoloi R.<sup>2\*</sup>

<sup>1</sup>Department of Zoology, Majuli College, Kamalabari, Majuli, 785110, Assam, INDIA. <sup>2</sup>Department of Zoology, D. R. College, Golaghat, Assam, 785621, INDIA.

\*Corresponding author Dr. R. Bordoloi Email: rimenbordoloi@yahoo.com

**Abstract:** The River Island, Majuli lies in the geographical ordinates between 26°45′ N- 27°12′ N latitude and 93°39′E-94°35′E longitude with mean height of 84.5 m above MSL. The present investigation was conducted on Ichthyofauna of the River Island Majuli, from January 2011 to December, 2012. During our study period we have encountered 79 species belonging to 10 orders and 23 families. Maximum diversity was observed in the order Cypriniformes which represents 31 species Order Cypriniformes ( 39.24%) followed by Siluriformes with 19 , Perciformes 18, Synbranchiformes3 (3.79%) ,Clupeiformes and Osteoglossiformes with 2 species(2.53%), Anguilliformes, Beloniformes, Cyprinidontiformes and Tetradontiformes each with 1 species(1.26%). Out of 79 species 29.11% are Lower Risk near threatened (LRnt) , 22.78% are not evaluated (NE), 20.25 % are Vulnerable (VU), 13.92% are Endangered , 6.32% are Lower Risk least concern (LRlc), 5.06 % are Exotic species, 2.53% are Data Deficient as per the report of the Conservation, Assessment and Management (CAMP,1998) plan on freshwater fishes of India. According to IUCN Red List category, 45.56% species are Least Concern (LC), 40.60% species are Not Evaluated (NE), 10.12% species are Near Threatened (NT) and 1.26 % Data Deficient (DD).

Keywords: CAMP, Conservation, Endangered, Vulnerable, IUCN, Majuli.

#### INTRODUCTION

Most significant contributions on fish diversity and beel ecology are those of Agarwala [1] in Tamrangew et al and, Abujam *etal*[2, 3] in Maijanbeel, Biswas & Boruah[4] in lentic and lotic water bodies of upper Brahmaputra basin, Bordoloi [5] in "closed" and "open" beels in upper Assam, Bordoloi[6] in Potiasola wetland, Jorhat, Bera *et al*[7] in Deeporbeel, Dakua *et al*[8], Hussain & Biswas [9] in wetland of Dhemaji, Paswan *et al*[10] in Borsalabeel of Jorhat and Singh *et al* [11].

The North East Region shares its fish fauna predominantly with that of the Indo- Gngetic fauna and to a small extent with the Burmese and South China fish fauna [12]. The North Eastern region of India is considered as one of the hot spots of freshwater fish biodiversity in the world [13].

Literature shows that 132 fish species with reference to their economic importance were recorded by Ghosh and Lipton [14], Sen[15] and Mahanta *etal*[16] recorded all together 183 fish species from Assam and the neighbouring North Eastern state. Sinha [17]his comprehensive review prepared a list of 230 fishes available in the North Eastern region. Nath and Dey [18] recorded a total of 131 species from the

drainages of Arunacha Pradesh. Sen[19] documented 267 species from North East India. Thevarious reports show a wide variation in the total number of species reported. As per NBFGR [20] report among the states, Assam has the largest number of ichthyo species (200), followed by Arunachal Pradesh (169), Meghalaya (165), Tripura (134), Manipur (121), Nagaland (68) and Mizoram (48).

# MATERIALS AND METHODS

#### Study area:

The geographical extent of the study area is 26°45' N- 27°12' N latitude and 93°39'E- 94°35'E longitude with mean height of 84.5 m above MSL (Fig.4). Majuli, bounded by the river Subanisri on the northwest, the Kherkatia Suti (a spill channel of the river Brahmaputra) in the northeast and the main Brahmaputra River on the south and the south west is regarded as the largest fresh water inhabited island of the world. Water yield of the Subansiri is 0.076 cumec/km<sup>2</sup>[21]. The Brahmaputra is a classic example of a braided river consisting of a network of interlacing channels with unstable bars and islands (locally known as chars). As the flow begins to rise with the onset of the monsoon, most of the islands are submerged and the river then flows in more or less single channel. The most striking feature is the continuous shift of the

thalweg (deep channel) from one location to another within the bankline, its movement being high in the rising stage (May to August), most erratic during the falling stage (September to October) and minimal in the low flow stages[21]. Land area of the Majuli and has been decreasing day by day. The land area as evidenced till 1966-1975, 1998 and 2008 were 706.14, 578.38 and 484.34km2 respectively[22]. The total average annual rate of erosion and deposition covering the entire period were 8.76 km<sup>2</sup>/yr and 1.87 km<sup>2</sup>/ yr [22].

Originally, the island was a narrow and long piece of land called Majoli (land in the middle of two parallel rivers that had Brahmaputra flowing in the north and the Burhidihing flowing in the south, till they met at Lakhu). Frequent earthquakes in the period 1661–1696 set the stage for a catastrophic flood in 1750 that continued for 15 days, which is mentioned in historical texts and reflected in folklore. As a result of this flood, the Brahmaputra split into two branchesone flowing along the original channel and the other flowing along the Burhidihing channel and the Majuli Island was formed. The Burhidihing's point of confluence moved 190 km east and the southern channel which was the Burhidihing became the Burhi Xuti. The northern channel, which was previously the Brahmaputra, became the LuitXuti. In due course, the flow in the Luit Xuti decreased, and it came to be known as the KherkutiaXuti and the BurhiXuti expanded via erosion to become the main Brahmaputra River [23].

During survey we recorded 155 small and large (0.001 - 1.7 sq.km.) wetlands in the Majuli. Fish samples were collected from various station of fish landing site of the River Island, Majuli. The fish species were identified with the help of standard procedure of Jayaram [24] and Talwar and Jhingran [25]. Fish samples were preserved in 5% formalin for further investigation. The individual species were weighted and recorded after collection. Information was collected from individual fishermen [26], local fishermen and Mohalder having more than 25 years fishing experiences.

## **RESULTS AND DISCUSSION**

During survey period we encountered 79 species belonging to 10 orders, 23 families. List of fish fauna and their conservational status are shown in the table 1, 2, 3& 4 and figure 1, 2,&.3. Order Cypriniformes was the dominant group with 31 species(39.24%) followed by Siluriformes with 19,

18,Synbranchiformes(3.79%), Perciformes Clupeiformes and Osteoglossiformes with 2 species(2.53%), Anguilliformes, Beloniformes, Cyprinidontiformes and Tetradontiformes each with 1 species(1.26%). Out of 79 species 29.11% are lower risk near threatened (LRnt) ,22.78% are not evaluated (NE), 20.25 % are vulnerable (VU), 13.92% are endangered, 6.32% are lower risk least concern (LRlc), 5.06% are exotic species, 2.53% are data deficient as per the report of the Conservation, Assessment and Management [27]plan on freshwater fishes of India. According to IUCN red list[28], 40.50% species are least concern (LC), 35.44% species are not evaluated (NE),10.12 % species are Near threatened (NT) and 1.26 % data deficient (DD).Number and percent contribution of different families and species under various orders are different. Order Siluriformes contributed 7 families followed by Perciformes 7 families, Synbranchiformes 2, Clupeiformes and Osteoglossiformes each Cypriniformes 2 families, Anguilliformes, Beloniformes, Beloniformes, Cyprinidontiformes and Tetradontiformes each 1 family.

Maximum diversity is observed in the order Cypriniformes which represents 31 species followed by Siluriformes 19, Perciformes 18, Synbranchiformes 3, Clupeiformes and Osteoglossiformes each 2 species while Anguilliformes, Beloniformes, Beloniformes, Cyprinidontiformes and Tetradontiformes were lowest species observed. Similar observation were reprtedby, Abujum[3] Singh [11], Bordoloi[5, 6], Balkhande and Kulkarn[29], Goswami et al [30], Wani & Gupta [31]. According to CAMP [27] endangered (EN) species are Mystus microphththalamus, Ompokbimaculatus, Ompokpabda, Chacachaca, Ompokpabo, Eutropiichthysvocha, Channa – barca, Tor putitora, Tor tor, Chitalachitala and Anguilla bengalensis but IUCN [28] such species have not been included as endangered. 13.92% species are endangered and 20.25 % vulnerable according to CAMP [27]. Higher percent species (35.44%) has not been assessed by IUCN [28] as compare to CAMP [27] report (22.78%) table 5 &6.

During investigation we reported 4 exotic species such as *Cyprinuscarpiocarpio*, *Ctenopharyngodonidella*, *Hypopthalmicthysmolitris* and *Puntiusjavanicus*. Introduction of such exotic species are seem to be serious threat to other native species. Studies suggest that native fish fauna is at the verge of extinction due to introduction of exotic species with regard to competition for food and spaces.

Table 1: Diversity of fish fauna

Systematic Position : Order :	Systematic Position : Family	Scientific Name	Local Name (Assamese)	CAMP [27]	IUCN [28]
Anguilliformes	1.Anguillidae	1.Anguilla bengalensis	Bakas mas/nadalbami	EN	NT

Beloniformes	2. Belonidae	2.Xenentodoncancila	Kokila mass	LRnt	LC
<b>CI</b> ::	2 (1) 1	3.Gudusia chapra	Karatimass	LRlc	LC
Clupeiformes	3.Clupeidae	4.Hilsailisha	Ilish mass	VU	NE
Cypriniformes	_	5.Amblypharyngodon mola	Moa mass	LRlc	NE
	4.Cyprinidae	6.Aspidopariajaya	Bariala mass	LRnt	LC
		7.Salmophasia bacaila	Selkonah mass	LRlc	LC
		8.Salmophasia phulo	Selkonah mass	NE	LC
		9.Esomus danricus	Danikona mass	LRlc	LC
		10.Raiamas bola	Korang	VU	NE
		11.Rosbora daniconius	Danikon amass	NE	NE
		12. <i>Puntius chola</i> (Hamilton,1822)	Puthi mass	VU	LC
		13.Puntius ticto	Chakariputh	LRnt	LC
		14.Puntius sophore	Puthi mass	LRnt	LC
		15.Puntius gelius	Puthi mass	NE	LC
		16.Puntius sarana	Senneeputhi	VU	LC
		17.Puntius conchonius	Puthi mass	VU	LC
		18.Puntius terio	Puthi mass	LRnt	LC
		19.Cirrhinus mrigala	Mirika mass	LRnt	LC
		20.Labeobata.	Bata mass	LRnt	LRnt
		21.Labeo gonius	Kuhi mass	LRnt	LC
		22.Cyprinus carpiocarpio	Common carp	Exotic	NE
	4.Cyprinidae	23.Ctenopharyngodon idella	Grass carp	Exotic	NE
Cypriniformes		24. <i>Hypopthalmicthys molitris</i>	Silver carp	Exotic	NE
• 1		25.Catla catla	Bahu mass	VU	NE
		26.L. calbasu	Kaliajoha	LRnt	LC LC
		27. <i>L. rohita</i> 28. Puntiusjavanicus	Rohu mass	LRnt Evotio	NE
		29. Puntius arnatus	JapaniPuthi Puthi mass	Exotic NE	NE
		30.Labeo pungusia	Heel gorya	VU	NE
		31.Tor putitora	Pithia mass	EN	NE
		32.Tor tor	Pithia mass	EN	NT
		33.Cirrhinus reba	Lachunbhangun	VU	LC
		34.Botia doria	Doria	VU	NE
	5.Cobitidae	35.Lepidocephalus guntea	Botia mass	NE	LC
Cyprini Dontiformes	6.Aplocheilidae	36.Aplocheilus panchax	Goroipipora	DD	LC
Osteoglossifor		37.Notopterus notopterus	Kanduli mass	LR-nt	LC
mes	7.Notopteridae	38.Chitala chitala	Humped featherback / chital	EN	NT
Perciformes		39.Chanda nama	Chanda Mass	NE	LC
	8. Chandidae	40.Parambassis ranga	Chanda mass	NE	LC
		41.Parambassis lala	Chandamass	NE	NT
	9.Nandidae	42.Nandus nandus	Gadgadi mass	LRnt	LRnt
		43.Badis badis	Randhani mass	VU	LC
	10.Gobiidae	44.Glossogobius giuris	Patimutura mass	LRnt	DD
	11. Anabantidae	45.Anabas testudineus	Kaoi mass	DD	NE
		46.Trichogaster fasciata	Kholihona	LRnt	NE
		47.Trichogaster sota	Vacheli mass	NE	NE
	12. Belontidae	48.Trichogaster lalius	Vacheli mass	NE	NE
		49.Trichgaster labiosa	Kholihona	NE	NE
					1
	13. Channidae	50. <i>Channa punctatus</i>	Goroi mass	LR-nt	NE

Hazarika AK et al., Sch. Acad. J. Biosci., November 2015; 3(11):878-885

		52.Channa gachua	Shengali mass	NE	LC
		53.Channa stewartii	Shoal mass	NE	NE
		54.C. striatus	Shoal mass	LR-Ic	NE
		55.Channa orientalis	Shoal mass	VU	NE
		56.Channa barca	Senga mass	EN	DD
		57.Mystus bleekeri	Singara mass	VU	LC
		58.Mystus cavasius	LaluwaSingara	LRnt	LC
		59.Mystus tengara	Singara mass	NE	LC
	14 Descrites	60.Mystus vittatus	Singara mass	Vu	LC
	14. Bagridae	61.Rita rita	Litha mass	LRnt	LC
		62.Aorichths aor	Ari mass	NE	NE
		63.Mystus pulcher	Singara	NE	LC
		64.Mystus microphththalamus	Gagal/Veow mass	EN	NE
	15. Siluridae	65. Ompokbimaculatus	Pabha mass	EN	NT
Siluriformes		66.Ompok pabda	Pabha mass	EN	NT
		67.Ompokpabo	Pabha mass	EN	NT
	16. Schilbeidae	68.Wallagoattu	Borali mass	LRnt	NE
		69.Ailia coila	Bahpotia mass	VU	NT
		70.Eutropiichthys vocha	Bacha mass	EN	NE
	17. Sisoridae	71.Gagata cenia		NE	LC
		72.Bagarius bagarius	Garuah mass	LRnt	NE
	18. Clariidae	73. Clariusbetrachus	Magur mass	VU	NE
	19. Chacidae	74. Chacachaca	Kurkuri	EN	LC
	20.Heteropneustidae	75.Heteropneustes fossilis	Singhi mass	VU	LC
Synbranchifor mes	21.Synbranchidae 22. Mastercembelidae	76.Monopterus cuchia	Cuchia mass	LRnt	LC
		77.M astacembelusarmatus	Bami mass	NE	LC
		78.Macrognathus pancalus	Tora mass	LRnt	NE
Tetraodontifor mes	23.Tetradontidae	79.Tetradon cutcutia	Gongatop	LRnt	NE

Hazarika AK et al., Sch. Acad. J. Biosci., November 2015; 3(11):878-885

Note :EN- Endangered, VU-Vulnerable, LRnt-Lower risk near threatened, LRlc- Lower risk least concern, DD-Data deficient, LC-Least Concern, NE- Not evaluated & NT - Near threatened.

Table 2:No.	of species and	percentage of fish	fauna as per	<b>CAMP</b> [27]
	· · · · · · · · · · · · ·	I		

Status	No. of species	Percentage
Lower risk threatened near(LRnt)	23	29.11
N otevoluated (NE)	18	22.78
Vulnerable (VU),	16	20.25
Endangered (EN)	11	13.92
Lower risk least concern (LRlc),	5	6.32
Exotic species	4	5.06
Data deficient(DD)	2	2.53
Total	79	

## Table 3: No of species and percentage of fish fauna as per IUCN [28] red list category

Status	No.of species	%
Least concern (LC)	36	45.56
Not evaluated (NE)	32	40.50
Near threatened (NT)	8	10.12
Lower risk near threatened(LRnt)	2	2.53
Data deficient (DD)	1	1.26
Vulnerable(VU)	0	0
Endanngered (EN)	0	0

### Hazarika AK et al., Sch. Acad. J. Biosci., November 2015; 3(11):878-885

Status	No. species.	CAMP[27]	CAMP [27]	IUCN[28]
Status	IUCN[27]	CAMP[27]	%	%
Least concern(LC)	36	0	0	45.56
Not evaluated(NE)	32	18	22.78	40.50
Near threatened(NT)	8	0	0	10.12
Lower risk near threatened (LRnt)	2	23	29.11	2.53
Data deficient(DD)	1	3	2.53	1.26
Vulnerable(VU)	0	16	20.25	0
Endangered(EN)	0	11	13.92	0
Exotic species	0	4	5.06	0



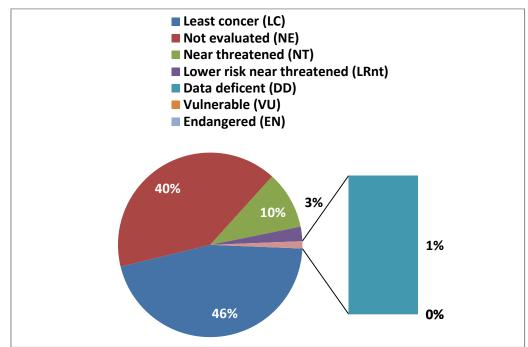
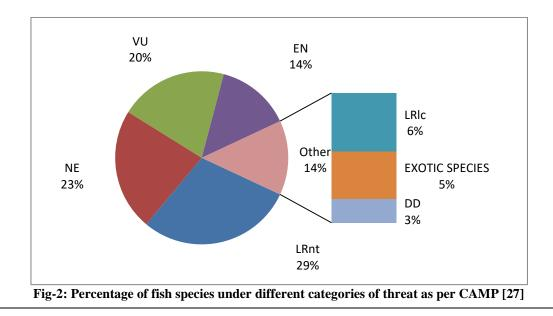


Fig-1: Percentage of fish species under different categories of threat as per IUCN [28]



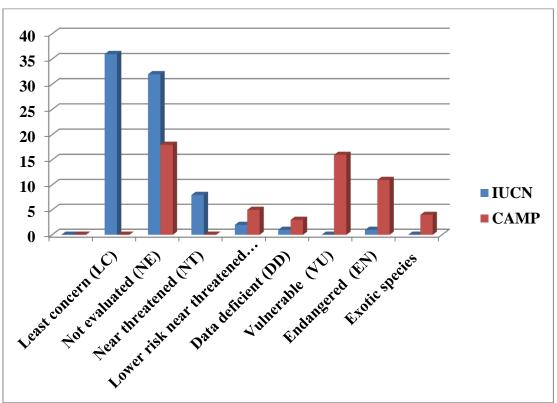


Fig-3: Number of fish species under different categories of threat as per CAMP [27]/ IUCN [28]



Fig 4.A map of Majuli, Assam.

#### CONCLUSION

Ecological degradation due to anthropogenic pressure and soil erosion are the most important factor for fish decreasing fish population in this region. The ecological degradation of the beels started with the arrival of the water hyacinth a century ago [32]. Rampant growth of this fast – growing weed contributing to eutrophication by slowing down water currents and depositing debris at the bottom. A number of fish species, such as are *Mystus microphththalamus*, *Ompokbimaculatus*, *Ompokpabda*, *Ompokpabo*, *Chacachaca*, *Eutropiichthysvocha*, *Channabarca*, *Tor*  *putitora, Tor tor, Chitalachitala* and *Anguilla bengalensis* are at the verge of extinction[33]. The use of unauthorized fishing gears is also important factor for declining fish population in this area.

#### Acknowledgement

Author will always remain grateful to the University Grant Commission (UGC) for providing financial assistance to carry out the research work. Author also offer heartiest thank to Principal & Head, Department of Zoology, Majuli College, Kamalabari, Majuli, Assam, for their support instead of providing me facilities.

#### REFERENCES

- 1. Agarwala NK; Limnology and fish productivity of Tamranga wetland in Bangaigaon district of Assam. With special reference to some productivity indicator, PhD Thesis, Gauhati University, Assam, 1990.
- Abujam SKS, Dakua SB, Bakalial B, Saikia AK, Biswas SP, Choudhury P; Diversity of Plankton in Maijan Beel, Upper Assam. Asian J Exp Biol Sci., 2011; 2(4): 562-568.
- Abujam SKS, Paswan G, Dakua S, Saikia AK; Faunal diversity and ecological status of Maijanbeel (Wetland). Fishing Chimes, 2012; 32(8): 43-48.
- 4. Biswas SP, Boruah S; Fisheries ecology of the North-Eastern Himalaya with special reference to the Brahmaputra River. Ecol. Eng., 2000; 16: 39-50.
- 5. Bordoloi R; Comparative study on fish and fisheries between a closed and an open type wetland of the Jorhat, District, Assam, Ph.D. Thesis, Gauhati University, 2010 ;200.
- 6. Bordoloi R; Ichthyofaun and fish production in Potiasola wetland of the Brahmaputra basin :International Journal of Zoologyad Research, 2014;4(2): 27-36.
- Bera SK, Dixit S, Basumatary SK, Gogoi R; Evidence of biological degradation in sediments of Deeporbeel Ramsar site, Assam as inferred by degraded Palynomorphs and fungal remains. Current Science, 2008; 95(2): 178-180.
- Dakua S, Singh ASK, Choudhury P, Biswas SP; A preliminary investigation on the fish and fisheries of Maijanbeel in upper Assam. Indian J. Environ. & Ecoplan., 2009;16 (1): 263-270.
- 9. Hussian Md, Biswas SP; Physico-chemical characteristics of a floodplain lake of Dhemaji in upper Assam. Bull. Life. Sci., 2011; 16: 81-9.
- Paswan G, Singh ASK, Biswas SP, Dey M; A Study of Certain Physico-Chemical Parameters of Borsola Beel (Wetland) of Jorhat. (Ed.) Proc. National seminar on 'Current Issues of Conservation and Wise Use of Wetlands in North Eastern Region of India', 2012; 291-29.
- 11. Singh ASK, Dakua S, Biswas SP; Physicochemical parameters and fish enumeration of Maijanbeel (wetland) of upper Assam. Geobios, 2009; 36: 184-188.
- Yadava YS, Chandra R; Some Threatened Carps and Catfishesof Brahmaputra River System. In Threatened Fishes of India, edited by P.V Dehadradri, P. Das and S.R Verma. Natcon Publ. 1994;4:45-55.
- 13. KoRelat M, Whitten T; Freshwater Biodiversity in Asia with special reference Po Fish: World Bank Tech. Paper No. 343. The world Bank, Washington, 1996; DC, 17-22.

- 14. Ghosh SK, Lipton AP; Ichthyofauna of the N.E.H. Region with special reference to their economic importance. ICAR Spl.Bulletin No.1 (ICAR Research Cornpiex, Shillong),1992;119-126.
- 15. Sen TK; The Fish fauna of Assam and the Neighboring North-Eastern States of India, Records of the Zoological Survey of India, Misc. ace. Paper no. 64, ZSI, Calcutta, 1998; pp. 216.
- 16. Mahanta PC, Srivastava SM, Paul SK; Preliminay aassessment of fish germplasm resources of North East Region to evolve strategy forconsewation. New Agricuiturist,1998; 8 (1).
- 17. Sinha M; Fish Genetic Resources of the North Eastern Region of India, Inland Fish. Soc. India, ZQi(9t) : 1994;1-19.
- Nath P, Dey SC; Fish and Fisheries of North eastern India . Vol. I : Arunachal Pradesh, 1997;140.
- Sen; Occurrence, distribution and status of diversified fish fauna of North East India. In: Fish GermplasmInventoryp and Conservation in North East India (Eds. A.G.Ponniah and U.K. Sarkar), NBFGR, Lucknow, 2000.
- 20. NBFGR, Participatory approach for fish biodiversity conservation on North East India, 2002; 411.
- Goswami DC; Fluvial Regime and Flood Hydrology of Brahmaputra River, Assam. In: V.S.Kale (ed.) Flood Studies in India, Memoir 41, Geological Society of India, 1998;53-75.
- 22. Dutta MK, Barman S, Aggarwal SP; A study of erosion-deposition process.es around Majuli Island, Assam Open access e-Journal Earth Science India,2010; 3 (4):206-216.
- 23. Sarma JN, Phukan M; Origin and some geomorphological changes of Majuli Island of the Brahmaputra River in Assam, India, 2004; 60, pp. 1-19.
- 24. Jayaram KC; The Freshwater Fishes of the Indian Region, Narendra Publ.House, Delhi, 1999; p. 551.
- 25. Talwar PK, Jhingran VG; Inland Fishes of India and Adjacent Countries, vol. I & II, Oxford 1991.
- 26. Jhingran VG, Dutta P; The Inland fisheries resources of India. Indian Soc. Agric. Stast.1968; 68-78,.
- 27. CAMP Report of workshop no "Conservation Assessment and Management Plan (CAMP) for Freshwater Fisher of India." Zoo Outreach organization and NBFGR, Lucknow, 22-26 September, 1998; India, 1-156.
- 28. www.iucn.,The Red List of Threatened Species. Version 2015.2. <www.iucnredlist.org>. Downloaded on 21 July , 2015.
- 29. Balkhande V, Kulkarni AN; Studies of Ichthyofaunal Diversity of Godavari River at Dhangar TakliTq Purna Dist., Parbhani, Maharashtra, India. International Journal of Animal Biology, 2015; 1(5):187-189.
- 30. Goswami UC, Basistha SK, Bora D, Shyamkumar K, Saikia B, Changsan K; Fish diversity of North

East India, inclusive of the Himalayan and Indo Burma biodiversity hotspots zones: A checklist on their taxonomic status, economic importance, geographical distribution, present status and prevailing threats International Journal of Biodiversity and Conservation, 2012;4(15):592-613.

- Wani OA, Gupta US; A study on Ichthyofaunal diversity of Sagarlake, Madhya Pradesh, India. International Journal of Biodiversity and Conservation, 2015; 7(3), 126-129.
- 32. Barua UK, Bgagowati AK; Beel fisheries of Assam Community based comanagement imperative NAGA. Icarmq, 2000;23 (2):36 -41.
- Dubey CE, Ahmed A; Problems for the conservation of freshwater fish metric resources in India and some possible solution. Naga.Iclarmq,1995; 18(3):21-25. 35.